SPECIFICATIONS

		N9	N70	N7	
Distance Measurement					
EDM System		Laser Class 3R ^①			
		Wave legnth: 650 - 690 nm. 150MHz Frequency			
Measurement Range		3500m	5000m	5000m	
	Reflective Sheet [®]	1000m	2000m	1500m	
	Reflectorless ⁴	1000m	2000m	1500m	
Accuracy	Single Prism	\pm (1 \pm 1ppm $ imes$ D)mm		m×D)mm	
	Reflective Sheet	\pm (3 $+$ 2ppm $ imes$ D)mm			
	Reflectorless	\pm (3 \pm 2ppm $ imes$ D)mm $^{ ilde{\mathbb{S}}}$			
Measuring Time	Prism	Tracking<0.1s, Fine<0.3s			
	Sheet	<0.3s			
Reflectorless		0.3-3s [®]			
Atmospheric Correction		Manual Input, Auto Correction			
Prism Constant		Manual Input			
Dist. Unit		Meter/US.Feet/International Feet/Feet-inch optional			
Minimum Distance Reading		0.1mm /1mm			
Laser Pointer		Coaxial Red Ligth			
Reading					
Measuring Time		Fine Mode < 0.3s; Tracking Mode < 0.1s			
Atmospheric Correction		Auto Correction			
Prism Constant		Manual Input			
Angle Measurement Measurement Method					
		AD	Absolute Encoding		
Diameter of Absolute	Encoding Disk	0.1	79mm ." or 1" option		
Minimum Reading		1"	or 1 option	2"	
Accuracy Detection Method			. 4		
Telescope		Horizontal: 4 path, Vertical: 4 path			
			Erect		
Image Effective Aperture		48mm (EDM 50mm)			
Magnification		30 X /3"			
Field of View		1° 30′			
Minimum Focusing Distance		1.4m			
Automatic Compensator		1.4111			
System		Dual-Axis Liquid-electric Sensor Compensation			
Working Range		+4'			
Accuracy		1"			
Sensitivity of Vial		-			
Plate Vial		30″ /2mm			
Circular Vial		10″ /2mm			
Laser Plummet (Defau	ult)		•		
Accuracy		\pm 1.5mm (in 1.5m InsHt)			
Wave Length		630nm - 670nm			
Laser Power		≤0.4mW			
Optical Plummet (Opt	tion)				
Image		Erect			
Magnification		3 X			
Focusing Range		0.5m - ∞			
Field of View		5°			
General					
Operate System		Windows CE 6.0			
Processor		Intel PXA310 624Mhz			
Memory		128M DDR, 512M NAND Flash			
Display		3.5inches LCD Touch Screen 640*480dpi			
Communication		RS-232, Mini USB, USB OTG, SD card			
		Bluetoot	Bluetooth V2.0+EDR, 10m range		
		WIFI 802.11			
Battery		Rechargeable Lithium Battery (x3)			
Voltage		7.4V DC			
		24 hours			
Operation Time					
		-	-20°C∼±50°C		
Operation Time					

STANDARD PACKING LIST

Main unit	1x
Lens cover	1x
Battery holder	1x
Battery LB-01	2x
Tools pouch	1x
Plummet	1x
SD card	1x
Manual	1x
Warranty card	1x
Charger LC-01	1x
Reflective sheet	1x
Carry case	1x
Belt	2x
Mini USB cable	1x

①EN60825-1: 2007 ②Good conditions: No haze, visibiliity about 40km. Overcast, no scintillation (3)Good conditions. With Koada gray card white side (90%) reflective. sheet size 60*60mm. 400m under good conditions with koada gray card grey side (18%). ④With Kodak gray card white side (90%) reflective. Reflectorless range /accuracy may vary according to measuring objects, observation situations and environmental conditions 5 Range less than 200m. When 200m to 500m, 5+2ppm and measurement time maximum less than 10 second ⑥Typical, under good conditions. Range less than 500m. It also depend on object surface. Maximum less than 10s

OPTIONAL ACCESSORIES



ATS-2 Wooden Tripod NLS-15 Prism Pole TK21T Prism Set

You Local Authorized Dealer



SOUTH SURVEYING & MAPPING TECHNOLOGY CO., LTD.

Add: South Geo-information Industrial Park, No. 39 Si Cheng Road, Tian He IBD, Guangzhou 510663, China Tel: +86-20-23380888 Fax: +86-20-23380800

E-mail: mail@southsurvey.com export@southsurvey.com impexp@southsurvey.com euoffice@southsurvey.com http://www.southinstrument.com



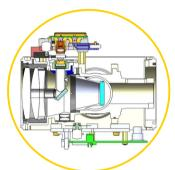
N7/N9 Series

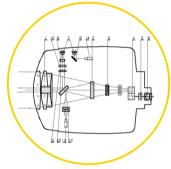
Total Station



World's First- Dual Laser EDM









How does dual laser works



Brand new dual laser EDM, it switches in & out light path by electronic laser circuit instead of motor control by mechanical parts.



Combine with updated EDM processor CORTEX M4, dual laser EDM will largely decrease the interval of measurement with stronger return signal.



Through improved noise reduction, weak signal processing is optimized (SNR increased 4 times).



Less light refraction and crosstalk with optimized optical structure.



Better alignment with coaxis mechanical improvement.



Multiple methods for data transfer.

Long-Range EDM



Up to 2000m reflectorless range with quick response in 0.3s. N7/N9 can easily handle the target in tough conditions, eg. roof, wires. also enables N7/N9 to achieve accurate (2+2ppm) measurement in 5.0km with prism.

Smaller Laser Spot



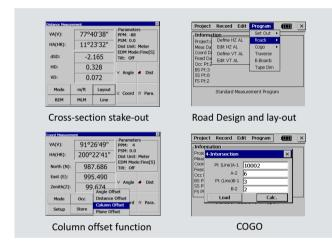
At the distance: 5m, 35m and 50m, N7/N9's laser spot has improved to an accurate size in 3mm, 12mm and 16mm. The smaller laser spot provides a precise guidance for target aiming.

Easy-to-use Onboard System

N7 series total station with fully-open Windows CE 6.0 operate system, featured South EGStar, MGStar, with unique applications.

- Reference Line
- Alignment Setout
- Cross-section Measurement and Stake Out
- Slope Measurement
- Road Design and Stake Out
- COGO, etc.

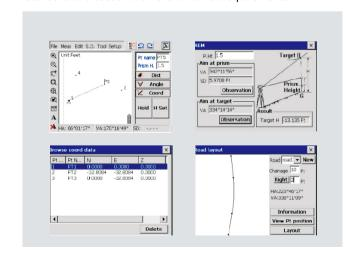
N7 offers the versatility of third-field software options to choose from, for example Microsurvey's Field Genius, Carlson's SurvCE or any other localized software. It allows you working in your best users experience and run your own developments under standard VGA display unit.



Onboard System

The large graphic display improves the efficiency to access menus and functions by fluent working-flow. N7/N9 afford a complete field-to-office solution to users, includes key features such as COGO Routines, Road Program, Coding, Resection, Stake-out, Reference Line, etc.

Windows CE 6.0 operating system also allows the user run the local software based on different market requirements.



Unique Functions

B-Boards

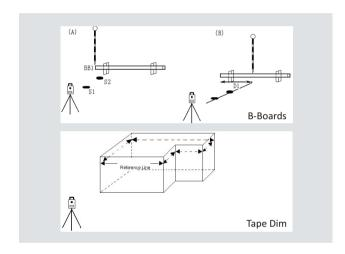
When stake-out points, particularly for building plots, it is usually necessary to mark a point with an offset.

Tape Dimensions

Tape dim is a program which integrates surveying using a total station and a measuring tape when a quick survey of an object is required.

String Setout

Setting out of points by string (point code) allows the setting out of points on a line created in design software.



Advanced Applications

N7/N9 series total station with the fully open Windows CE 6.0 operate system, featuring South EGStar, MGStar, Field Genius, SurvCE or any other localized software. It can meet different kinds of request or demands with a highest capability, easier the measurement than normal.

With advanced roading, surfacing, slope staking, smart-points, N7/N9 is the best choice for your daily work.

