### **SPECIFICATIONS**

GNSS Features	
Channels	WIFI
GPSL1, L1C, L2C, L2P, L5	Modem
GLONASS	
BDSB1I,B2I,B3L,B1C,B2A,B2B*	WIFI hot spotReceiver broadcasts its hot spot form web UI
GALILEO	accessing with any mobile terminals WIFI datalinkReceiver can transmit and receive correction
SBASL1C,L1A*	data stream via WiFi datalink
NaviC/IRNSS	data stream via vviri dataimk
QZSS L1,L2C,L5*	
MSSL - Band(Reserve)	Data Storage/Transmission
Positioning output rate	Storage
Initialization time<10s	extendable up to 128GB
Initialization time	Automatic cycle storage(The earliest data
militalization reliability	Files will be removed automatically while the
	Memory is not enough)
Desitioning Desirion	Support external USB storage
Positioning Precision	The customizable sample interval is up to 20Hz
Code differential GNSS Horizontal: 0.25 m + 1 ppm RMS	Data transmission Plug and play mode of USB data transmission
Vertical: 0.50 m + 1 ppm RMS	Supports FTP/HTTP data download
Static(long observations)Horizontal: 2.5 mm + 0.1 ppm RMS	Data format Static data format:STH,Rinex2.01,Rinex3.02,etc.
Vertical: 3 mm + 0.4 ppm RMS StaticHorizontal: 2.5 mm + 0.5 ppm RMS	Differential data format: CMR, RTCM2.1,
	RTCM2.3,RTCM3.0,RTCM3.1,RTCM3.2(recommended)
Vertical: 3.5 mm + 0.5 ppm RMS Rapid staticHorizontal: 2.5 mm + 0.5 ppm RMS	GPS out put data format:NMEA0183,PJK plane
	coordinate,Binary code
Vertical: 5 mm + 0.5 ppm RMS PPKHorizontal: 3 mm + 1 ppm RMS	Network model support: VRS,FKP,MAC,
Vertical: 5 mm + 1 ppm RMS	Fully support NTRIP protocol
RTK(UHF)Horizontal: 8 mm + 1 ppm RMS	
Vertical: 15 mm + 1 ppm RMS	Sensors
RTK(NTRIP) Horizontal: 8 mm + 0.5 ppm RMS	Electronic bubble Controller software can display electronic
Vertical: 15 mm + 0.5 ppm RMS	bubble, checking leveling status of the
RTK initialization time	carbon pole in real-time
SBAS positioningTypically < 5m 3DRMS	IMUBuilt-in IMU module, calibration-free
BANDA-L	and immue to magnetic interference
Vertical: 10-30cm (5-30min)	ThermometerBuilt-in thermometer sensor, adopting intelligent
IMULess than 10mm + 0.7 mm/° tilt to 30°	temperature control technology, monitoring
IMU tilt angle0° ~ 60°	and adjusting the receiver temperature
	and dajabing in o robottor tomporataro
Handinara Barfarmana	
Hardware Performance	User Interaction
Dimension	Operating systemLinux
Dimension	Operating systemLinux ButtonsSingle button
Dimension	Operating system
Dimension	Operating system
$\begin{array}{llllllllllllllllllllllllllllllllllll$	Operating system
Dimension.       135mm(W)×135mm(L)×84.75mm(H)         Weight.       890g(battery included)         Material.       Magnesium aluminum alloy shell         Operating temperature       -25°C~+65°C         Storage temperature.       -35°C~+80°C         Humidity.       100% Non-condensing	Operating system
$\begin{array}{llllllllllllllllllllllllllllllllllll$	Operating system
Dimension       135mm(W)×135mm(L)×84.75mm(H)         Weight       890g(battery included)         Material       Magnesium aluminum alloy shell         Operating temperature       -25°C∼+65°C         Storage temperature       -35°C∼+80°C         Humidity       100% Non-condensing         Waterproof/Dustproof       IP68	Operating system
Dimension	Operating system





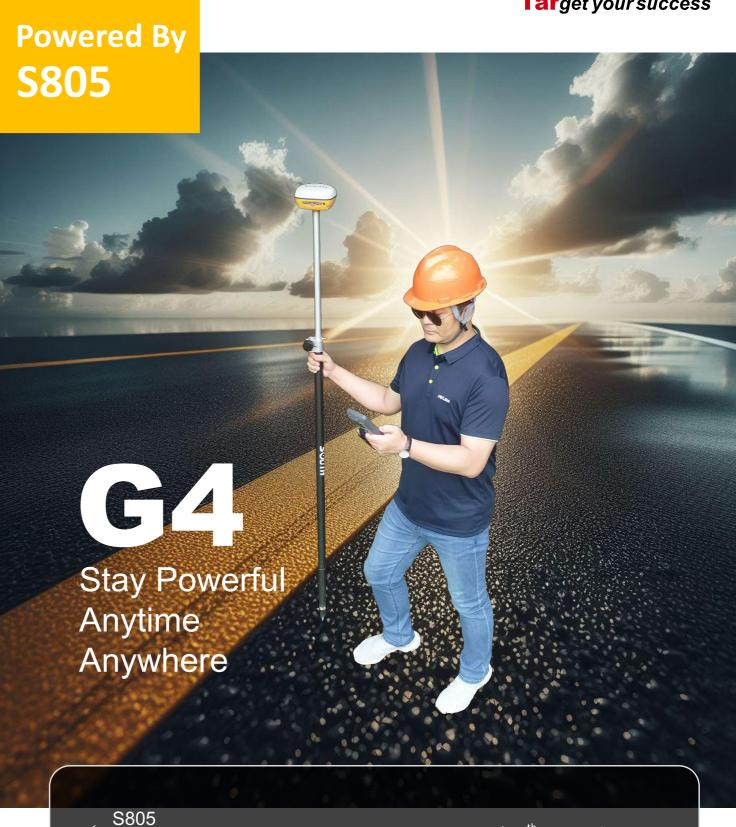
#### SOUTH SURVEYING & MAPPING TECHNOLOGY CO., LTD.

Add: South Geo-information Industrial Park, No.39 Si Cheng Rd, Guangzhou, China Tel: +86-20-23380888 Fax: +86-20-23380800

 $E-mail: mail@southsurvey.com \\ export@southsurvey.com \\ impexp@southsurvey.com \\ gnss@southsurvey.com \\ http://www.southinstrument.com \\ http://www.southsurvey.com \\$ 

# SOUTH **Tar**get your success

√ 4<sup>th</sup> generation IMU



✓ Farlink 2.0

1698 channels



S805, the New Pop Star

# Save Weak Signal

SOUTH always spares no efforts to invest in innovations. Through unremitting research and improvement of the multisatellite positioning algorithm, we have developed—the S805 GNSS engine.

It has 1698 channels to track more satellites and weak signals.

The more important improvement is about the success rate and speed of obtaining a fixed solution. Previously, under the dense forest and surrounded by buildings, it was impossible to get a fixed solution. Now with G4, you don't have to wait a long time to get fixed. It used to take minutes, but now it takes tens of seconds.



Farlink 2.0

# Less Limitation Better Performance

Here comes the Farlink 2.0. After years of hardware and firmware updates, Farlink 2.0 can undertake larger data and provide more stable transmission.

In addition, Farlink 2.0 can receive data from one specific base. Even though there are several bases transmitting with the same frequency, your rover will receive data from the correct base

Each radio had extreme temperature-changing testing from 20  $^{\circ}\text{C}$  to 60  $^{\circ}\text{C}$  .




The 4th Generation IMU

## Almost All-time Usable

In 2023, two major updates were launched: Calibrate-free Initialization & Stability Improvement.

For 2024, we have a new update again: when you rotate the pole, IMU sensor remains usable.

In the past, surveyors would rotate the pole when changing the direction of travel or adjusting the attitude of the receiver, sometimes it disables IMU. Now the new update eliminates the loss of Inertial-Measurement-Usable Status in most scenarios to improve the availability and productivity of IMU.



Material

## More Robustness & Durability

The body of the G4 is made of AZ91D magnesium alloy, which has high strength and excellent heat dissipation. The surface is sprayed with metallic paint, which makes the G4's body resistant to scratches, impacts, and rust.

The top cover of the G4 is made of polycarbonate by one-piece molding. It has good fire resistance and anti-deformation properties. GNSS signal will be received evenly from all directions.

**Appearance** 

# By Surveyors, For Surveyors

Based on the opinions and suggestions of old users, we redesigned the color and indicator light of the receiver.

The yellow bodywork makes surveyors and the instrument more conspicuous. On the construction site, in the dense forest, others will easily notice the users of G4 and protect their safety.

Now surveyors can check the receiver's working status more clearly in complicated environments such as forests or at night. At the same time, it can be better seen from a long distance.

**Complete Set of Modules** 

# Prepare for All Conditions

G4 is equipped with every basic module like network, 2W radio, WiFi, IMU and extendable SSD (up to 128GB).

With all these modules installed, G4 is a utility player in the field. No matter what environments it encounters, neither for now nor in the future, G4 can always start to work with appropriate modules.

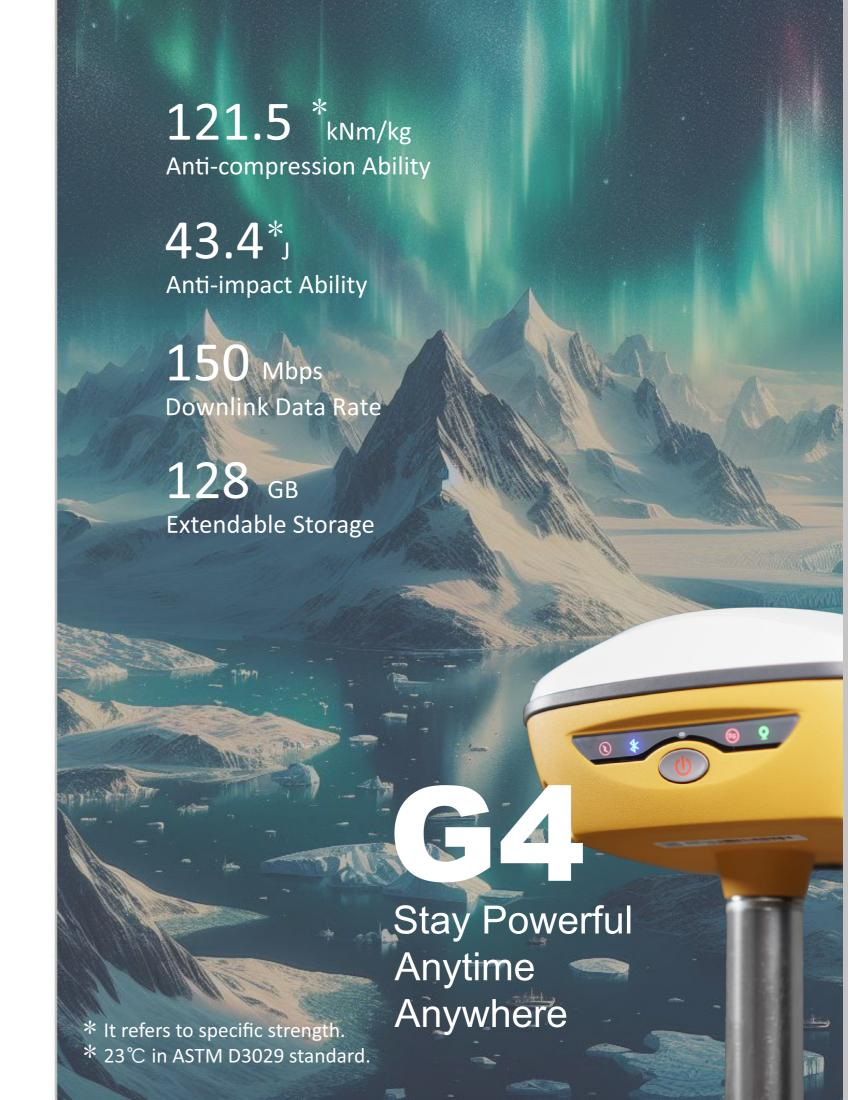
**Complete Set of Modules** 

# Unique SOUTH Algorithm, Reliable Working Power

SOUTH research team has a number of core technologies and unique algorithms, such as the SOUTH algorithm. It can correct data from harsh environments to obtain better accuracy.

Fixed-keep allows continuing to measure for a few minutes after losing the fixed solution.

Beidou PPP and Galileo HAS help you achieve precise point positioning through satellite broadcasted signals, so you can even work in areas without CORS corrections. Your success is our target.



## **SurvStar APP**

## Field Data Collection & Mapping: The Most Advanced is Here

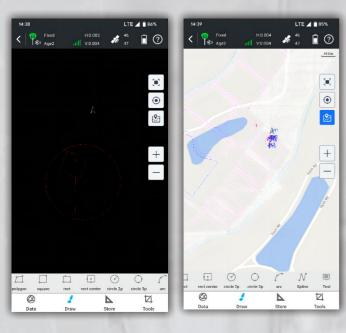
#### Measure & Draw: Save Time in Field work and Office



This feature allows you to draw the result map while completing point measurements.

- Before measuring points, users can choose the shape of the target object to be measured from 11 preset figures. The software will guide you to measure points in an order and automatically connect lines and complete the drawing of the figure.
- The .dxf or .dwg maps created on-site can be used directly in office work.
- Users can assign measured objects with different attributes, to different layers for measurement and management, making no mistakes.

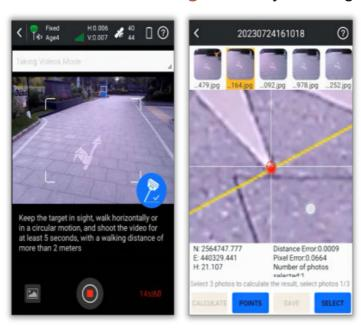
## **CAD Draw**: Drafting without a PC



Select points to form a polygon, and directly identify the area division points for the surveyor to stake out. There is no more need for the user to guess a position to measure, and then to adjust.

- · CAD drawing does not require a computer.
- CAD files prepared on office PCs can be edited and managed by users on RTK data collection terminals.
- Drawing tools include up to 11 types of figures and one type of text.

#### Visual Positioning: Industry-Leading Non-Contact Measurement Technology

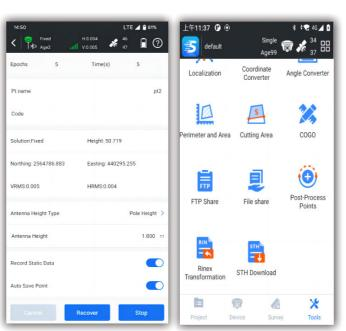


(This function only works with the receiver models that have front-facing camera or dual-cameras)

Photogrammetry Measurements can be conducted by taking pictures or videos. Coordinates of all points in the photos can be acquired.

- Now, target points that are inaccessible due to dangerous environments, poor satellite signals, or impassable terrain can be measured remotely.
- The captured image data can also be used with software like SGO, Pixel4D, DJI Terra, and CC for 3D modeling.
- Image measurement data can also be combined with drone measurement data to address issues of blurriness and deformation in ground data models collected by drones.

#### Static & PPK Measurement: More Assistance Now is Available



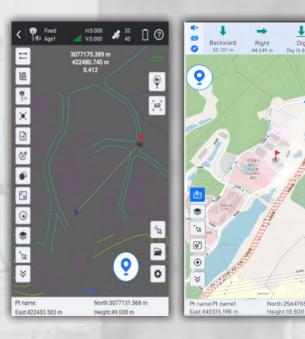
The software provides both static and PPK data collection capabilities.

- Data can be downloaded wirelessly, no need for a PC and cables.
- It is possible to convert .sth files into RINEX files right on the data collector or tablet or your phone, no need of PC.
- Data can be shared with others through mobile Internet.
- The accuracy of PPK data collection is as high as Trimble equipment, the result can be directly imported for use in TBC.

## SurvStar APP

## Stakeout: Lighten Your Load, Increase Your Output

#### **CAD Stake-Out**: Save Labor Cost and Reduce Errors

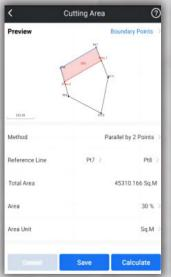


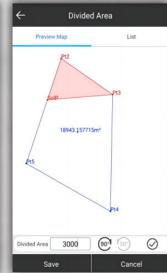
Traditional data collection software requires users to import points or lines to be setout from .csv or .txt files, users need to spend quite a lot of time to edit point and line libraries.

Moreover, for complex shapes such as curves, circles, and polygons, the traditional stake-out process is complicated. Now, our new CAD stake-out program offers a superior solution for surveyors.

- No need for manual editing of point libraries.
- Staking-out geometric shape is faster and easier.
- No need for obtaining coordinate files before work. Staking-out can be done with just a CAD drawing.
- Online maps and CAD drawings can be displayed simultaneously, improving accuracy.
- AR guide lines make staking-out more intuitive.

### Area Division: Developed for Professional Cadastral Survey and Stake Out



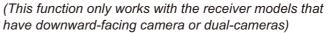


Select points to form a polygon, and directly identify the area division points for the surveyor to stake out. There is no more need for the user to guess a position to measure, and then to adjust.

- Six methods of division to determine the area division points. The methods are flexible and suitable to different user needs.
- The graphic display is intuitive and understandable.

#### Live-View Stake-Out: Faster, More Accurate, More Intelligent



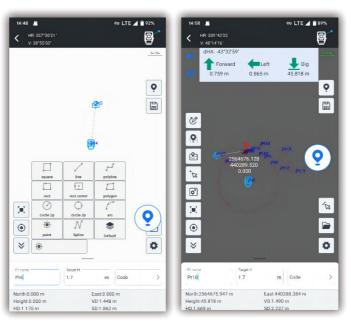


Users utilize the real-time imagery captured by the camera at the bottom of the receiver and the AR guide lines displayed by the software, to locate the target points.

- When users perform stake-out with a dualcamera GNSS receiver, the software can call upon both cameras to work together. At medium to long distances, the software uses the front-facing camera to indicate the direction of travel, and at close range, it uses the downward-facing camera to find the specific location. This further increases the speed of staking out.
- AR guide lines can be displayed in point staking out, line staking out, and CAD staking out programs.

#### **Additional Features**

# Compatible with Multiple Devices



The App Now works with GNSS, Total Station, Echo Sounder, GIS Tablet, in future it will work with SLAM Scanner, Terrestrial Lidar Scanner.

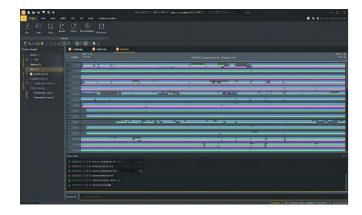
# Innovations for Better User Experience

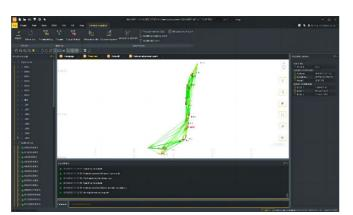
- RTK Data Backup
- QR Code Share
- Multiple Basemap Support
- Basemap
- Adjustment
- Network Mount Point Sorting
- NMEA Output Setting

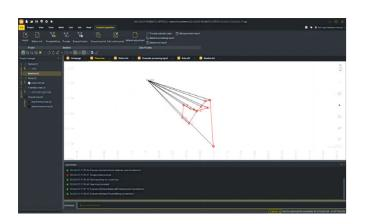
....

# **SOUTH Geo Office (SGO)**

## Ideal GNSS Data Processor, Help You To Keep Advancing









## **Data Processing & Reporting**

When surveyors need to do post-processing of GNSS data, our software always can provide state-of-the-art technology to help you to produce optimal results. User just need to import field data, the software will automatically process GNSS baselines. Once results come out, the software can generate reports.

## RINEX Import and Export

This feature enables users to import the third party GNSS receiver data into our software and post-process it, by using the industry standard RINEX format.

## **High Accuracy Guaranteed**

RTK check, the unique function in our software, can compare RTK and PPK results to automatically acquire the most accurate coordinates for each target point.

It fills up the gap of poor corrections in RTK or hindered observations in PPK.

This improvement is to provide guarantee for your every survey.

## **3D Modelling**

User can import photogrammetry image data into the software, to achieve 3D modeling, visually presenting geographic information data such as coordinates, areas, and volumes.

Model data can be transformed into different formats and applied with various coordinate parameters based on actual needs, making it adaptable to a wider range of application scenarios.

